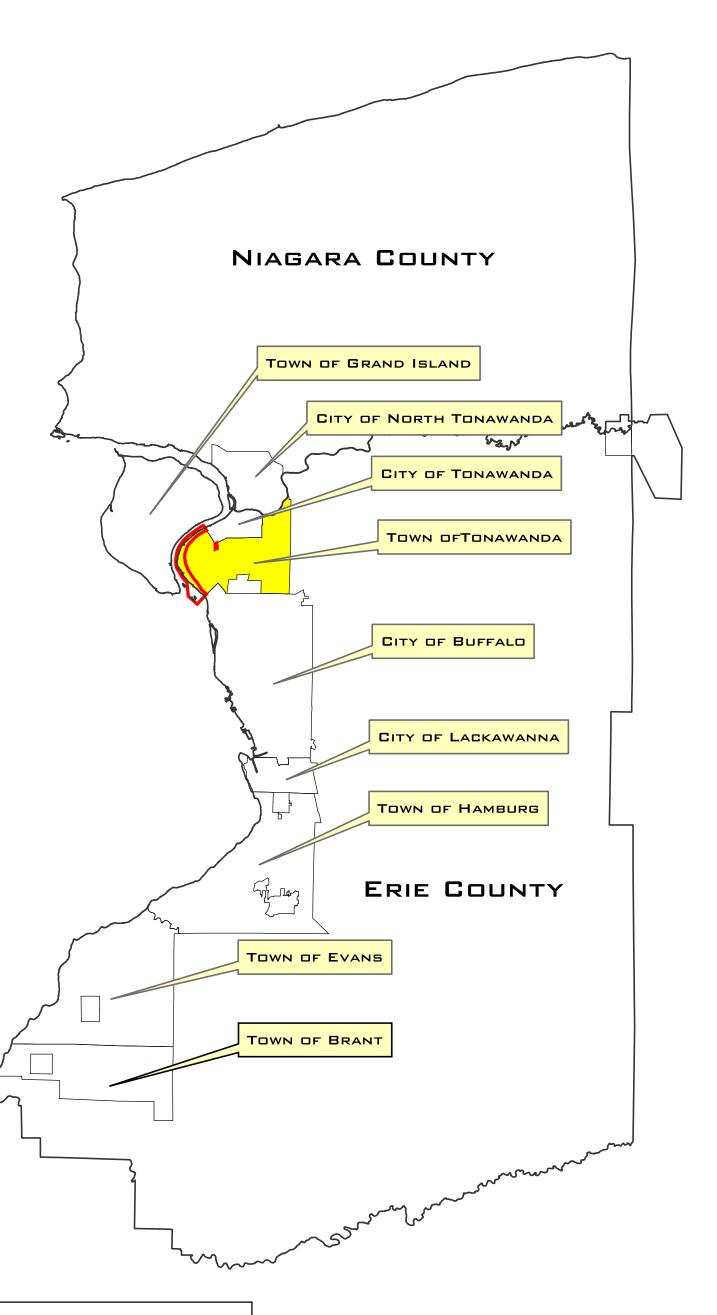


MAP 2: REGIONAL SETTING

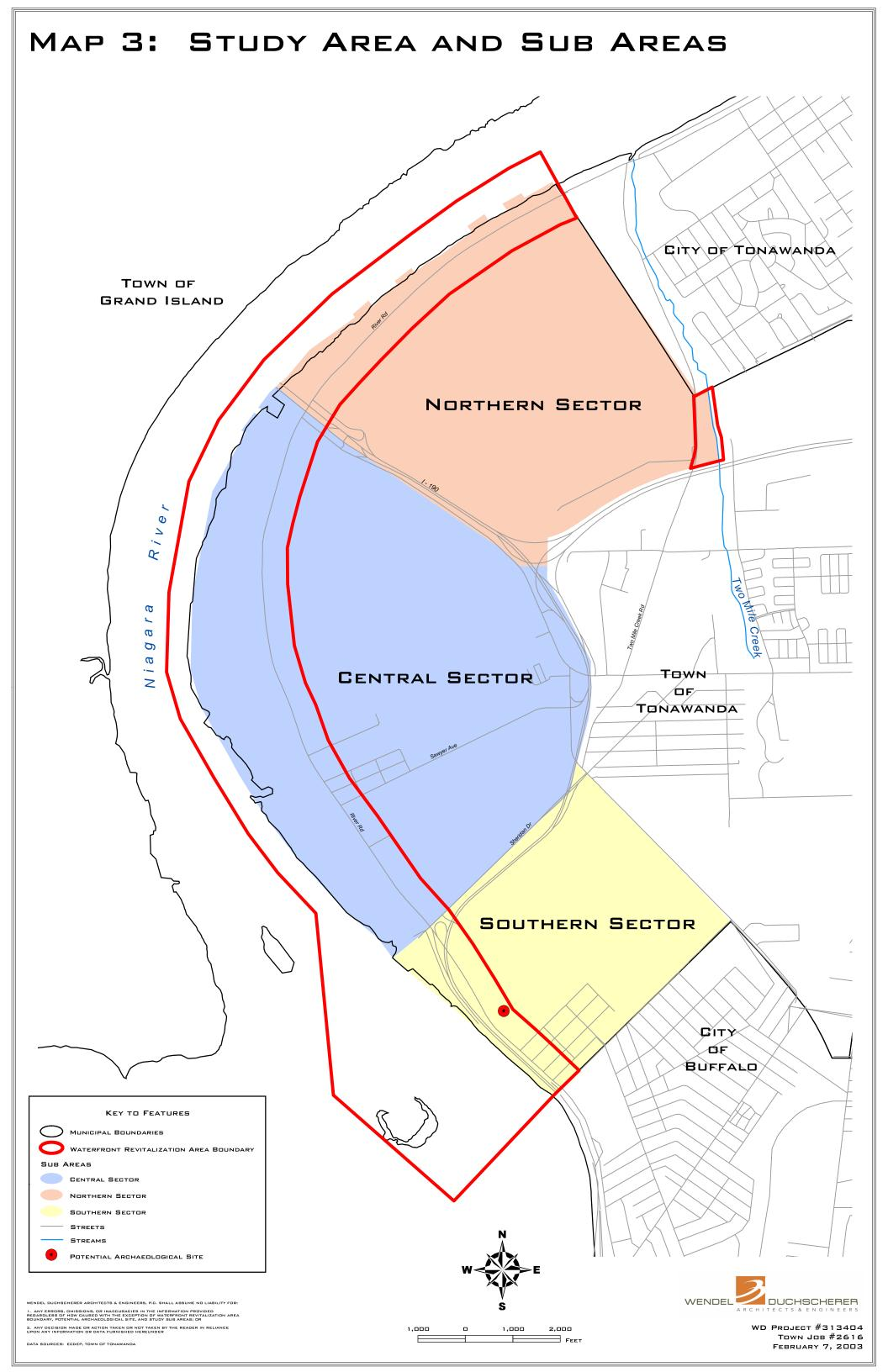


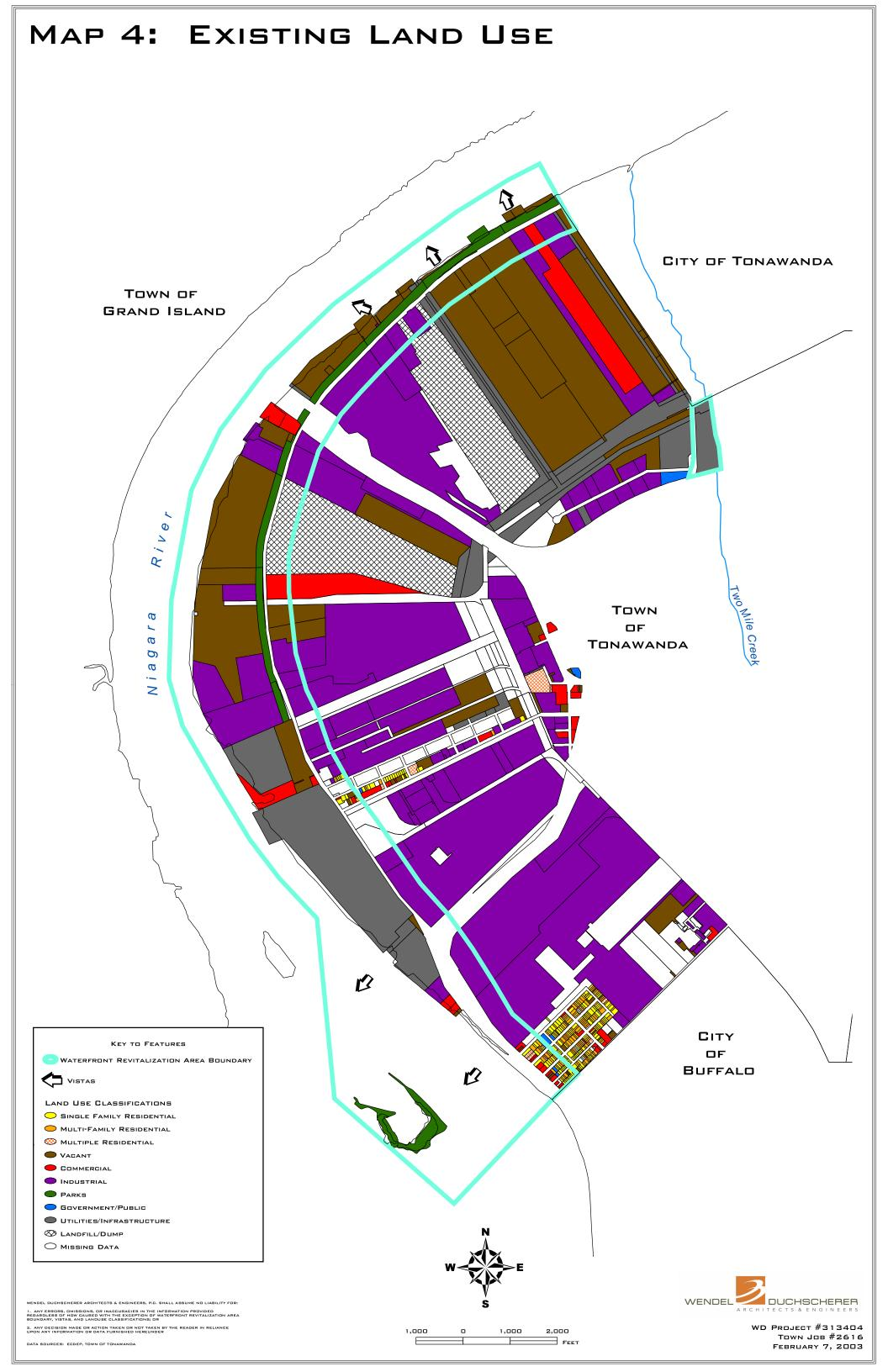


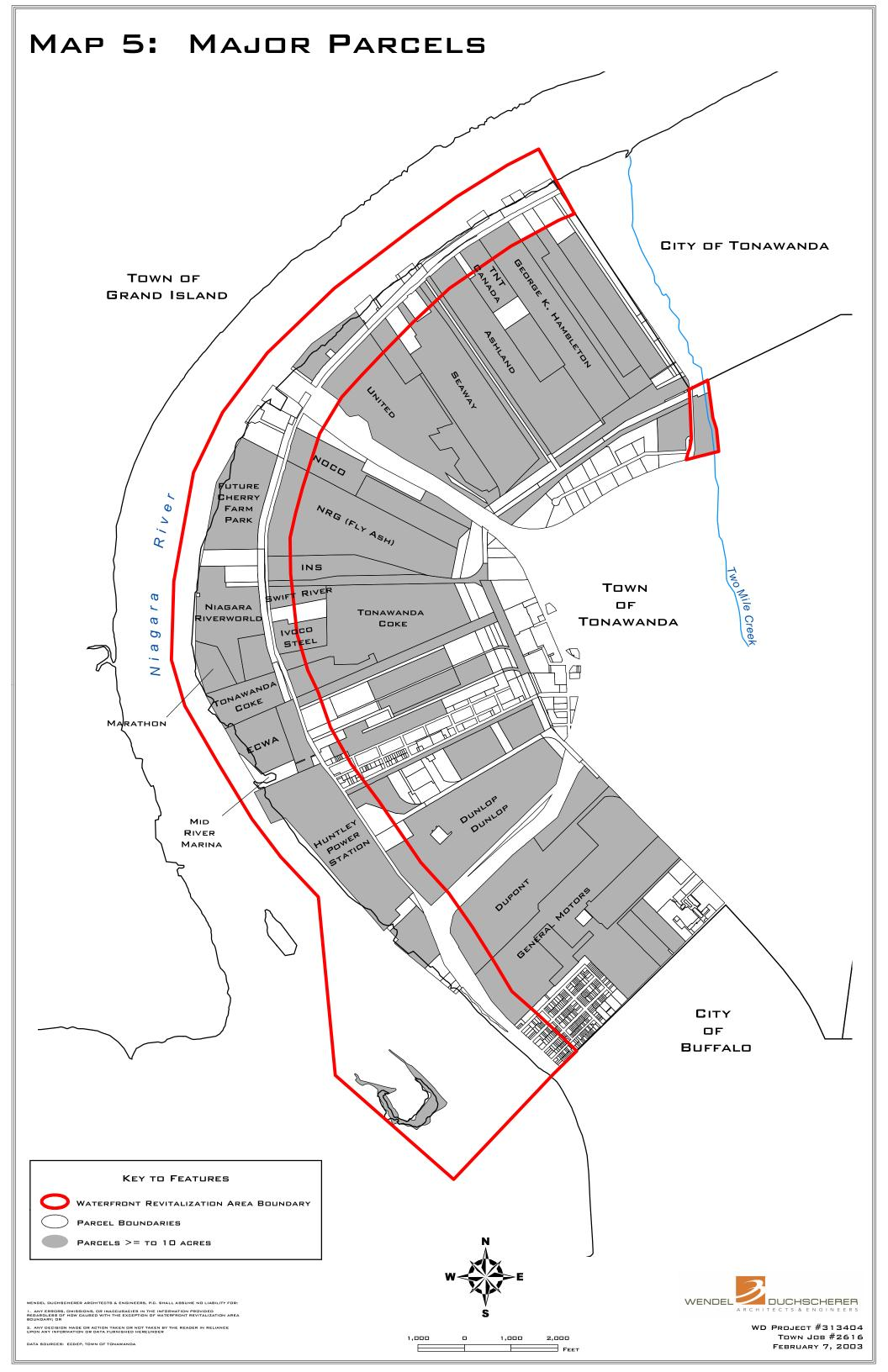


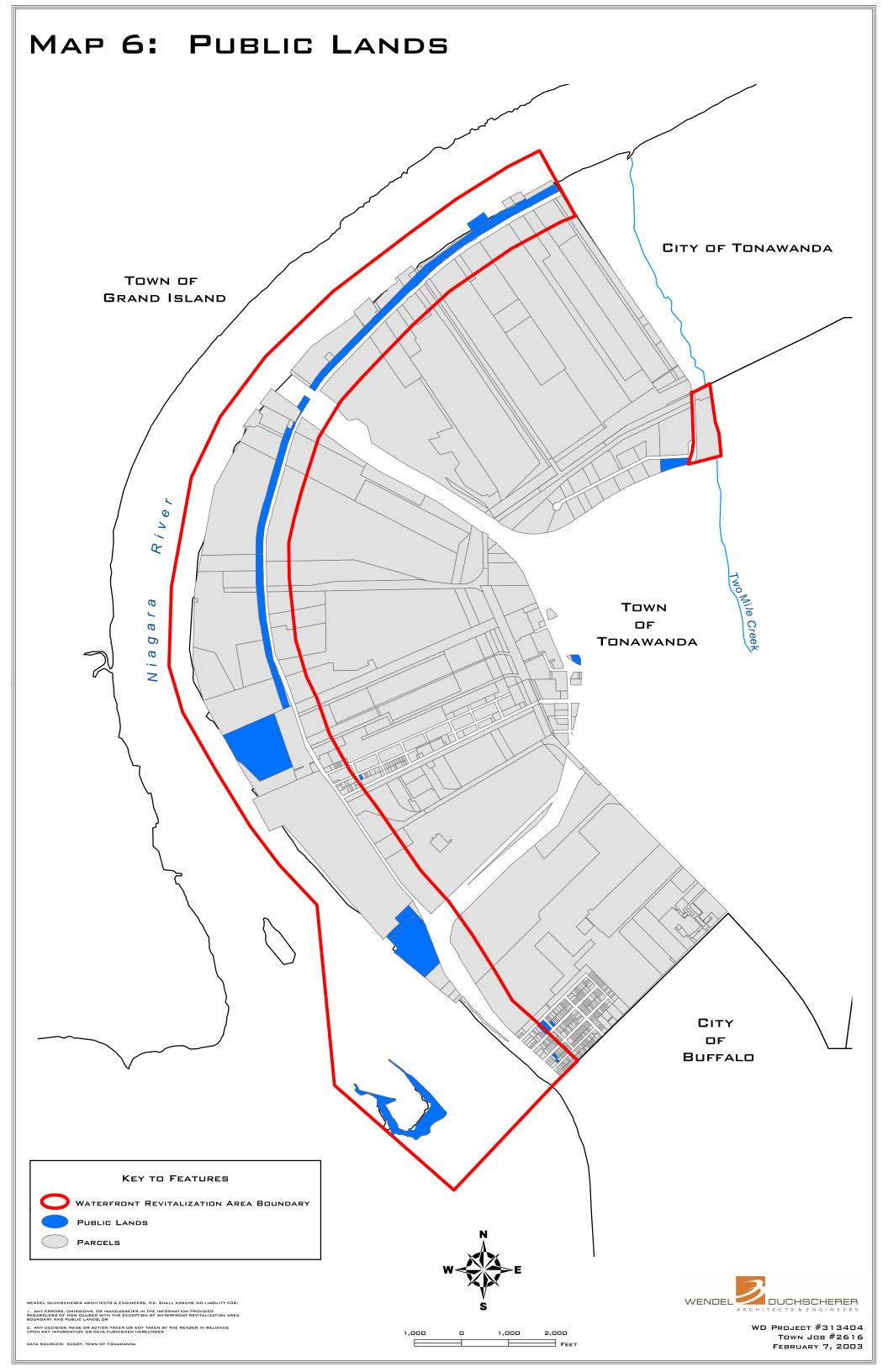






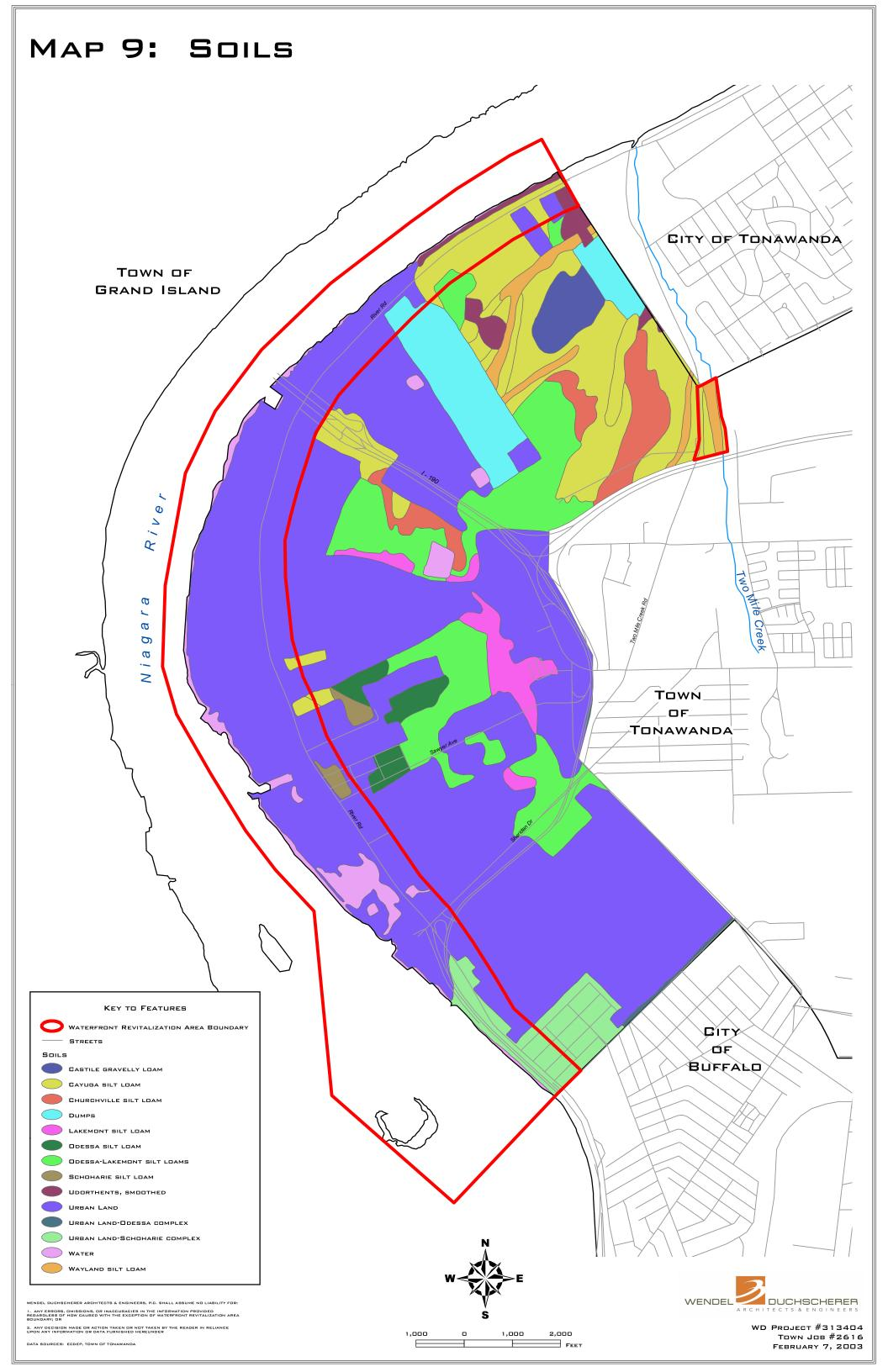


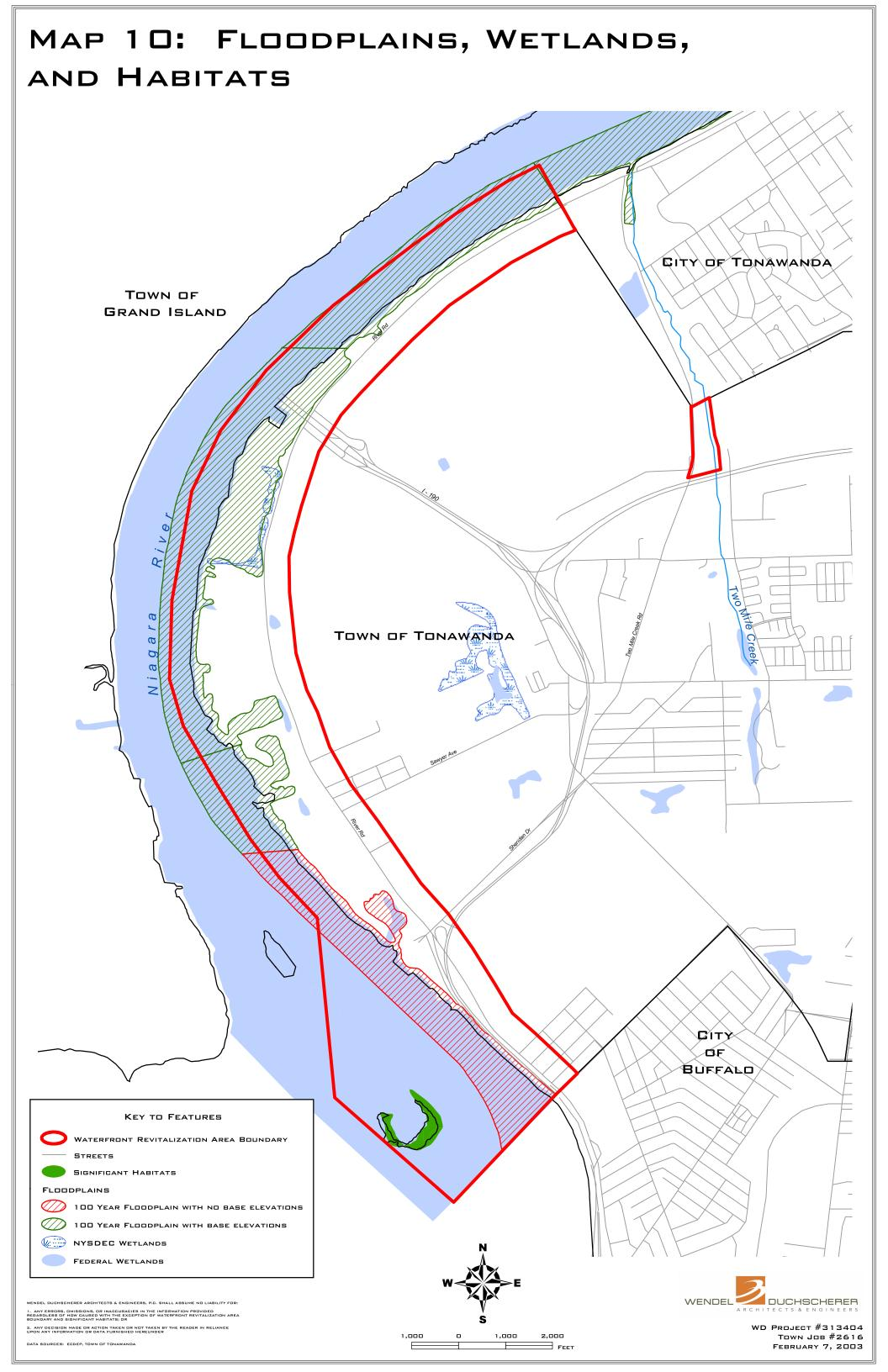


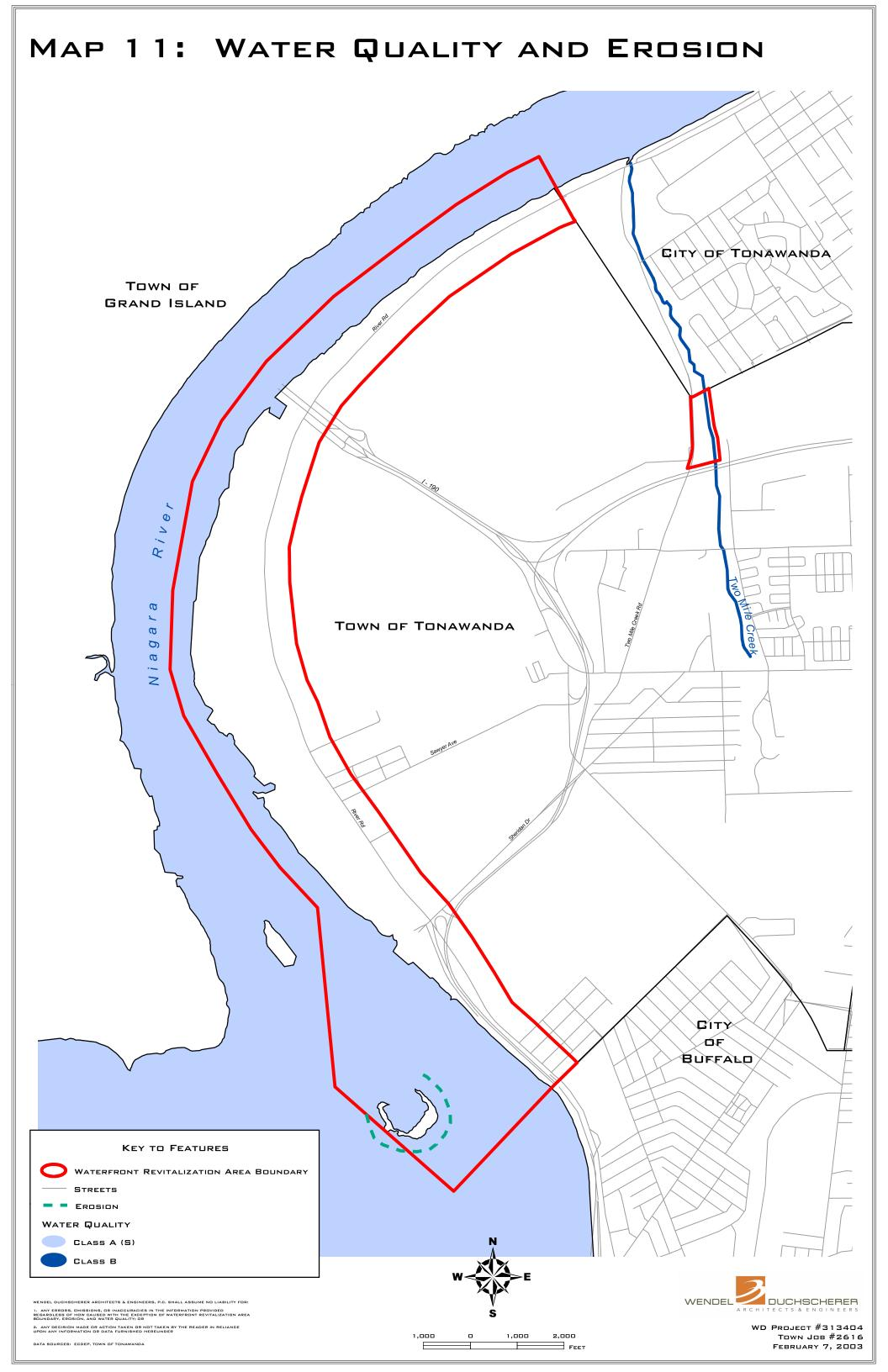


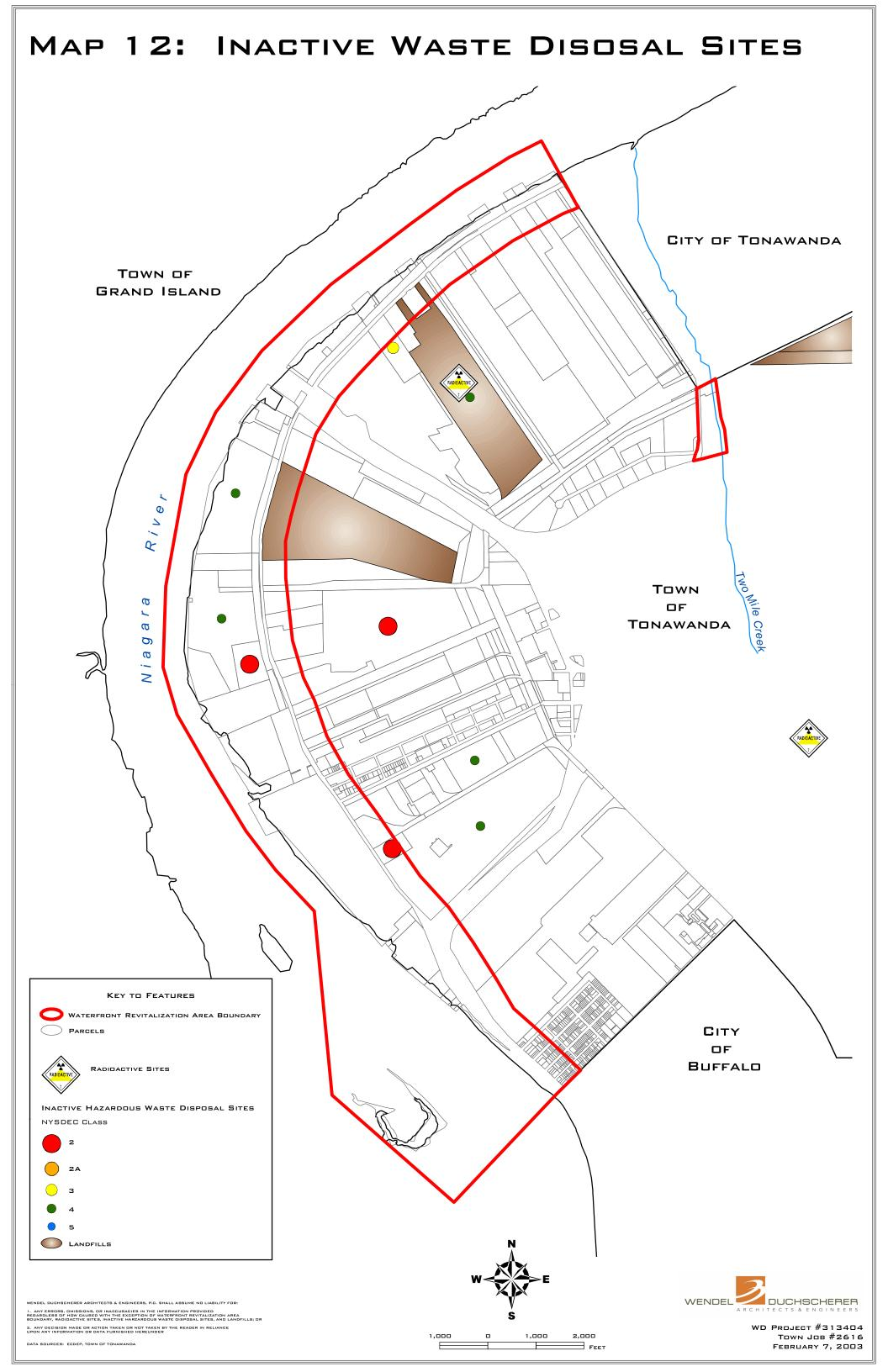
MAP 7: PROPOSED ZONING CLASSIFICATIONS WITH RIVER ROAD OVERLAY CITY OF TONAWANDA TOWN OF GRAND ISLAND 2 8 6 TONAWANDA $\boldsymbol{\omega}$ 2 KEY TO FEATURES WATERFRONT REVITALIZATION AREA BOUNDARY PARCEL BOUNDARIES CITY PROPOSED ZONING DISTRICTS OF GI - GENERAL INDUSTRIAL BUFFALO WID - WATERFRONT INDUSTRIAL WB - WATERFRONT BUSINESS WMU - WATERFRONT MIXED USE DISTRICT RHC - RETAIL HIGHWAY COMMERCE B - SECOND RESIDENTIAL DISTRICT C - GENERAL BUSINESS DISTRICT C1 - RESTRICTED BUSINESS DISTRICT PS - PERFORMANCE STANDARDS USE DISTRICT SCHOOL - PARK - CEMETERY RIVER ROAD OVERLAY SUBAREAS BUSINESS TRANSITION AREA THRUWAY IMPACT AREA LIGHT INDUSTRIAL CORRIDOR AREA DUCHSCHERER WENDEL WD PROJECT #313404 2. ANY DECISION MADE OR ACTION TAKEN OR NOT TAKEN BY THE READER IN RELIANCE UPON ANY INFORMATION OR DATA FURNISHED HEREUNDER 1,000 2,000 1,000 TOWN JOB #2616 DATA BOURCES! ECCEP, TOWN OF TONAWANDA FEET FEBRUARY 7, 2003

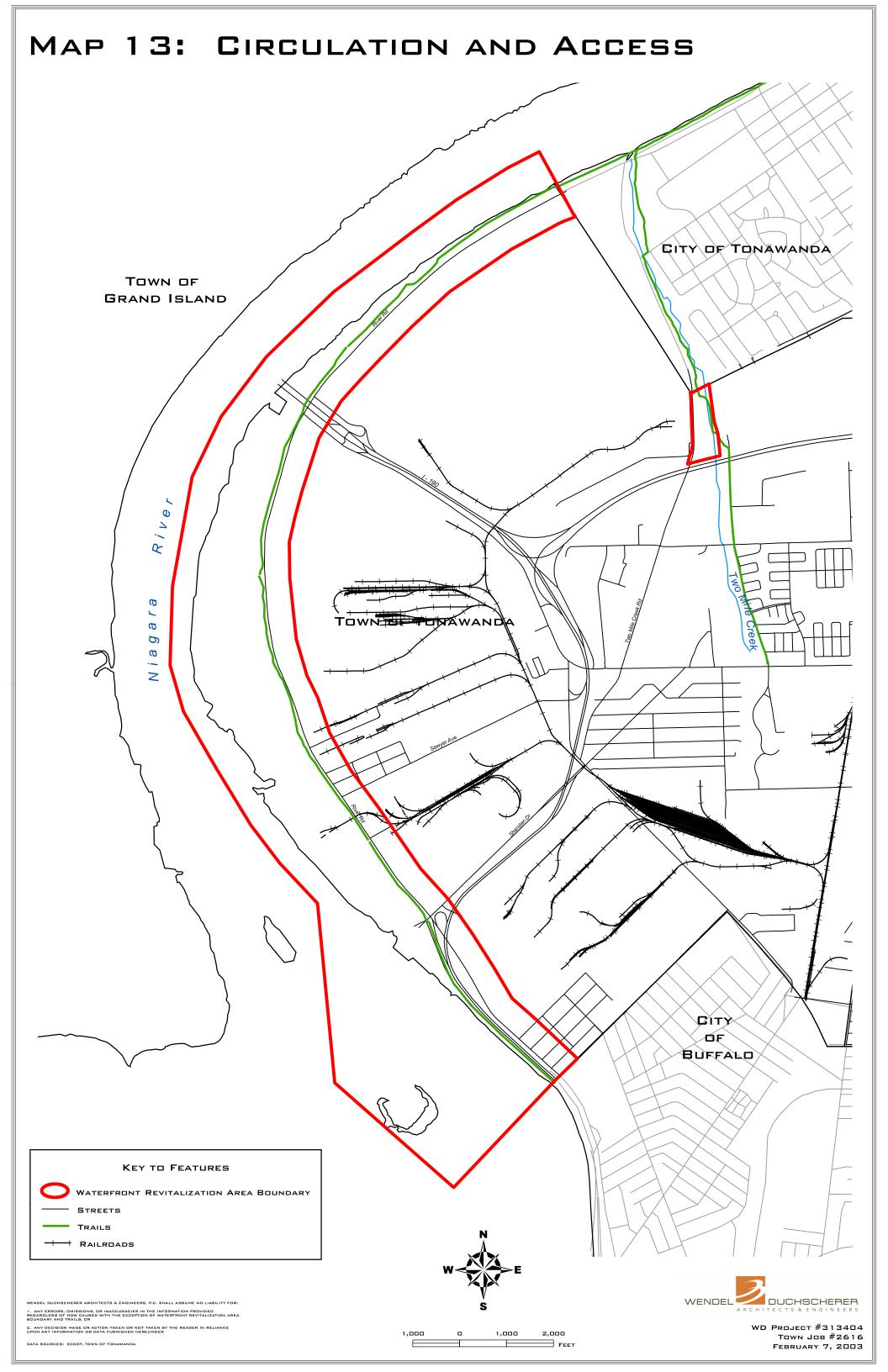
MAP 8: VACANT LAND - DEVELOPABLE **PARCELS** CITY OF TONAWANDA TOWN OF GRAND ISLAND RIVer Town r a OF ø TONAWANDA 8 Nia CITY OF **BUFFALO** KEY TO FEATURES WATERFRONT REVITALIZATION AREA BOUNDARY VACANT LAND - DEVELOPABLE PARCELS PARCELS DUCHSCHERER WENDEL DUCHSCHERER ARCHITECTS & ENGINEERS, P.C. SHALL ASSUME NO LIABILITY FOR: 1. ANY ERRORS, OMISSIONS, OR INACCURACIES IN THE INFORMATION PROVIDED REGARDLESS OF HOW CAUSED WITH THE EXCEPTION OF WATERFRONT REVITALIZATION AREA SOUNDARY AND VACANT LAND - DEVELOPABLE PARCELES; ID: 2. ANY DECISION MADE OR ACTION TAKEN OR NOT TAKEN BY THE READER IN RELIANCE UPON ANY INFORMATION OR DATA FURNISHED HEREUNDER $\ensuremath{\mathsf{N}}$ WD PROJECT #313404 2,000 1,000 1,000 TOWN JOB #2616 FEBRUARY 7, 2003 DATA SOURCES: ECDEP, TOWN OF TONAWANDA FEET



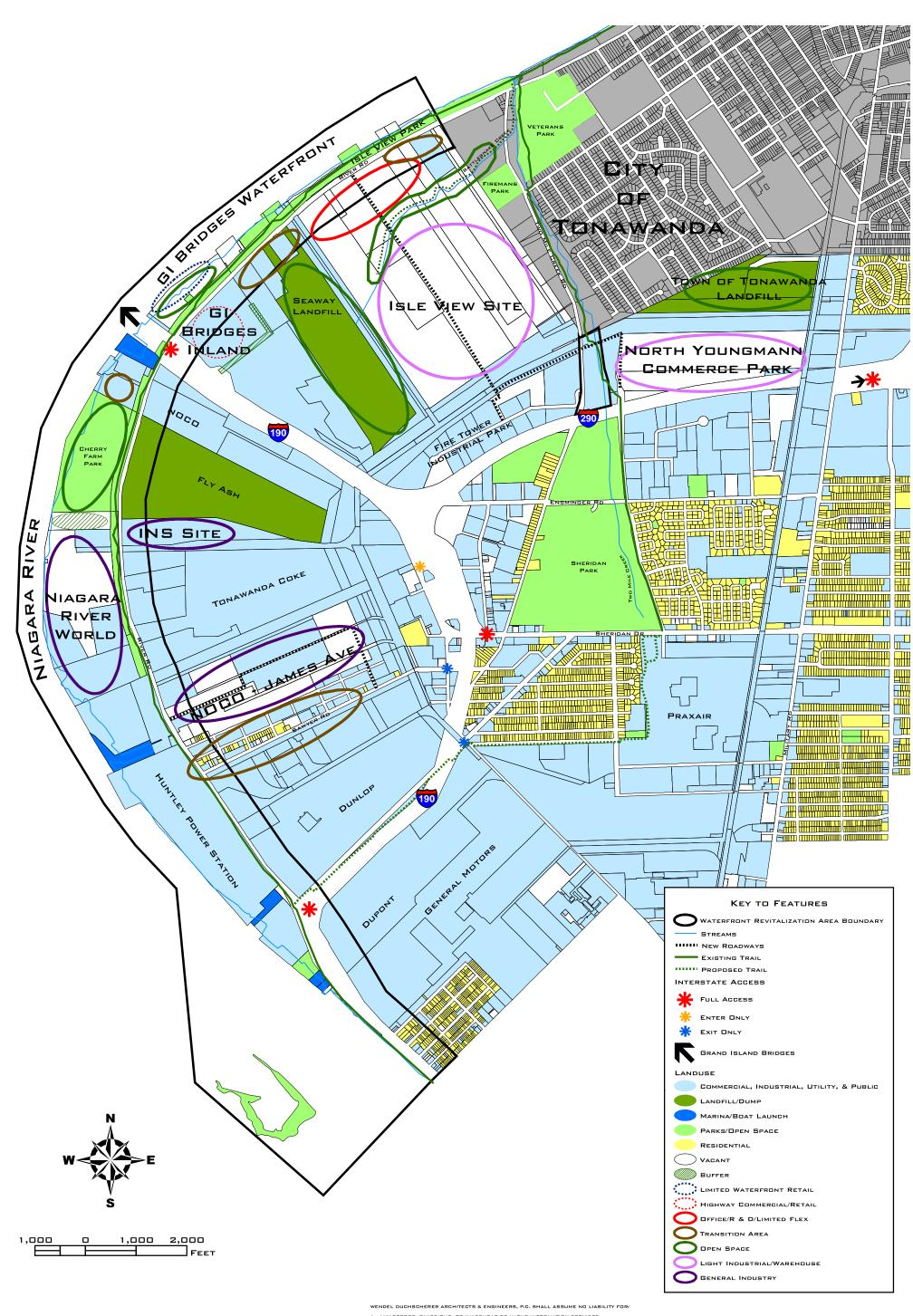








MAP 14: PROPOSED LAND & WATER USES





1. ANY ERRORS, OMISSIONS, OR INACCURACIES IN THE INFORMATION PROVIDED REGARDLESS OF HOW CAUSED WITH THE EXCEPTION OF WATERFRONT REVAITALIZATION AREA BOUNDARY, STREAMS, NEW ROADWAYS, EXISTING TRAIL, PROPOSED TRAIL, INTERSTATE ACCESS, GRAND ISLAND BRIDGES, LANDUSE, BUFFER, LIMITED WATERFRONT RETAIL, HIGHWAY COMMERCIAL RETAIL, OPEN SPACE, TRANSITION AREA, OFFICE/RAD/LIMITED FLEX, LIGHT INDUSTRIAL/WAREHOUSE, GENERAL INDUSTRY OR

2. ANY DECISION MADE OR ACTION TAKEN OR NOT TAKEN BY THE READER IN RELIANCE UPON ANY INFORMATION OR DATA FURNISHED HEREUNDER

DATA SOURCES: TOWN OF TONAWANDA, ECDEP